

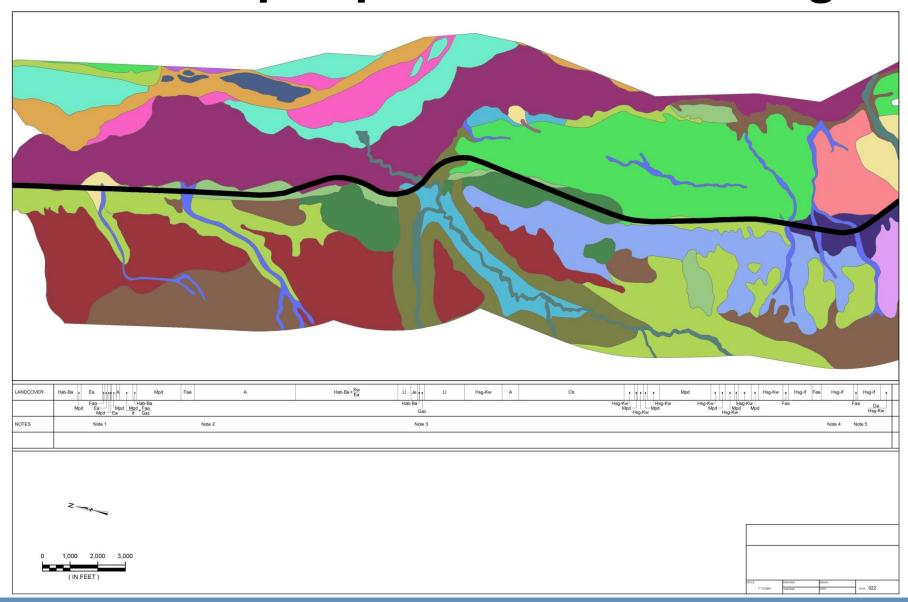
Extending Data-Driven Pages with .NET and ArcObjects

GeoDev Meetup - Freezing in Anchorage, AK February 19th, 2015

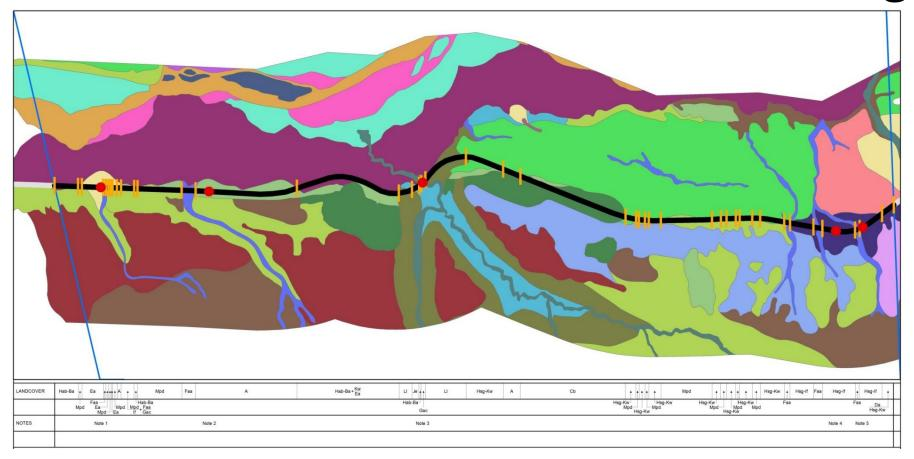
David Howes, Ph.D.
David Howes, LLC
dhowes.com



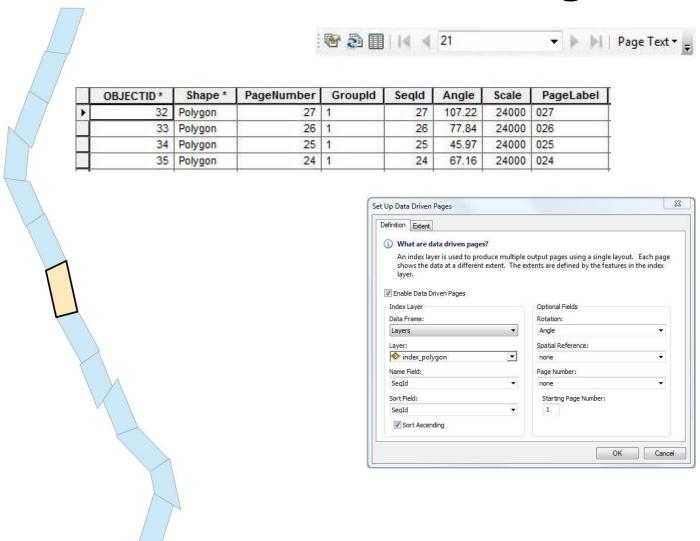
Task: Develop Map Series with Custom Figure



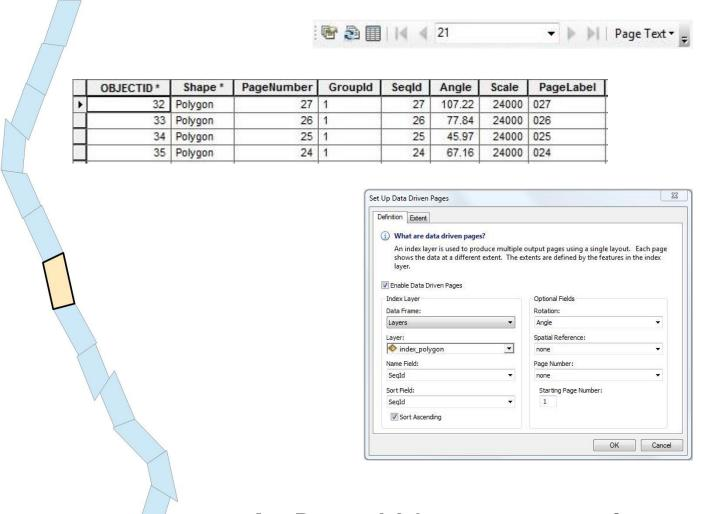
Tie Profile Bars & Labels to Linear Referencing



Start with Data-Driven Pages

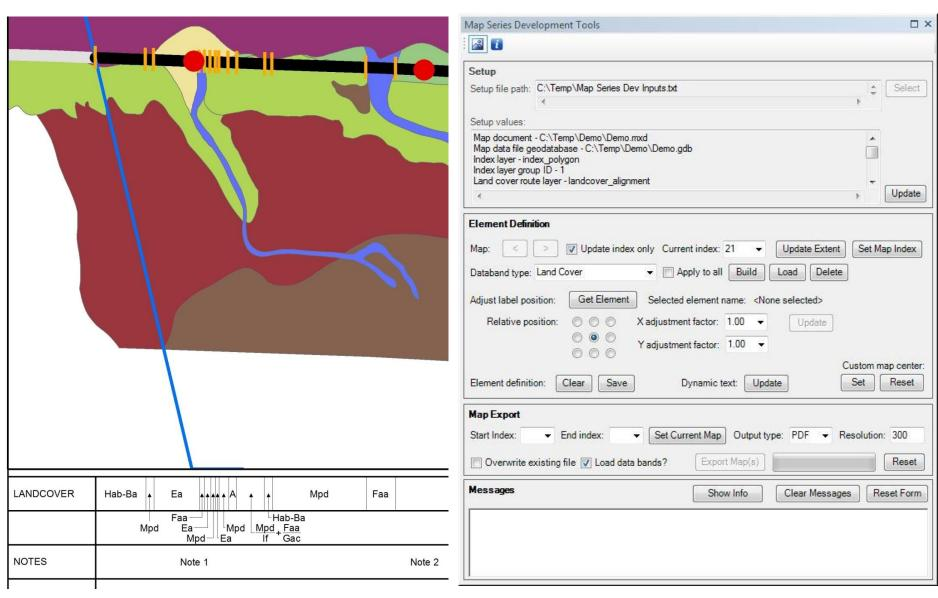


Start with Data-Driven Pages



ArcPy - add/remove map elements

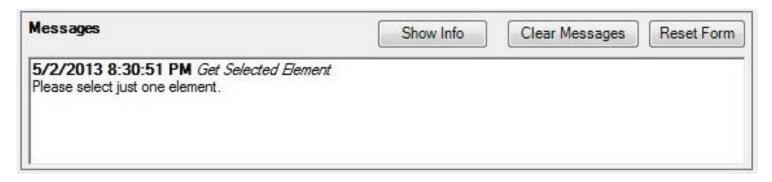
Create a .NET Add-In

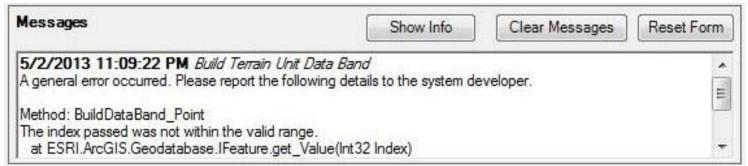


Store Element Properties in a Table

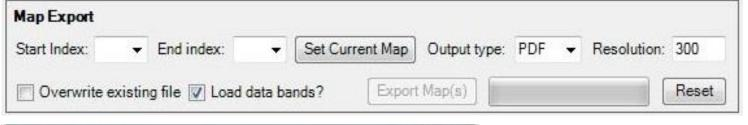
BJECTID *	MapDocumentPath	IndexGroupID	IndexSeqID	ElementType	ElementName	PropertyName	PropertyValue	CreationDate
21313	C:\Temp\Demo\Demo.mxd	1	21	Text	DBD_LC_Text_2_LowerLabel_2	Text	Tn	5/2/2013 10:09:34 PM
21314	C:\Temp\Demo\Demo.mxd	1	21	Text	DBD_LC_Text_2_LowerLabel_2	ColorRGB	33554432	5/2/2013 10:09:34 PM
21315	C:\Temp\Demo\Demo.mxd	1	21	Text	DBD_LC_Text_2_LowerLabel_2	Size	6	5/2/2013 10:09:34 PM
21316	C:\Temp\Demo\Demo.mxd	1	21	Text	DBD_LC_Text_2_LowerLabel_2	PtX	14.9635999999991	5/2/2013 10:09:34 PM
21317	C:\Temp\Demo\Demo.mxd	1	21	Text	DBD_LC_Text_2_LowerLabel_2	PtY	3.5581000000002	5/2/2013 10:09:34 PM
21318	C:\Temp\Demo\Demo.mxd	1	21	Text	DBD_LC_Text_2_LowerLabel_2	HorizontalAlignment	esriTHACenter	5/2/2013 10:09:34 PM
21319	C:\Temp\Demo\Demo.mxd	1	21	Text	DBD_LC_Text_2_LowerLabel_2	VerticalAlignment	esriTVACenter	5/2/2013 10:09:34 PM
21320	C:\Temp\Demo\Demo.mxd	1	21	Text	DBD_LC_Text_2_LowerLabel_2	AnchorPoint	esriTopMidPoint	5/2/2013 10:09:34 PM
21321	C:\Temp\Demo\Demo.mxd	1	21	Line	DBD_LC_Line_2_LabelSeparator_2	ColorRGB	33554432	5/2/2013 10:09:34 PM
21322	C:\Temp\Demo\Demo.mxd	1	21	Line	DBD_LC_Line_2_LabelSeparator_2	Width	0.25	5/2/2013 10:09:34 PM
21323	C:\Temp\Demo\Demo.mxd	1	21	Line	DBD_LC_Line_2_LabelSeparator_2	FromPtX	14.7945999999993	5/2/2013 10:09:34 PM
21324	C:\Temp\Demo\Demo.mxd	1	21	Line	DBD_LC_Line_2_LabelSeparator_2	FromPtY	3.60310000000027	5/2/2013 10:09:34 PM
21325	C:\Temp\Demo\Demo.mxd	1	21	Line	DBD_LC_Line_2_LabelSeparator_2	ToPtX	15.1327000000001	5/2/2013 10:09:34 PM
21326	C:\Temp\Demo\Demo.mxd	1	21	Line	DBD_LC_Line_2_LabelSeparator_2	ToPtY	3.60310000000027	5/2/2013 10:09:34 PM
21327	C:\Temp\Demo\Demo.mxd	1	21	Line	DBD_LC_Line_2_LabelSeparator_2	AnchorPoint	esriCenterPoint	5/2/2013 10:09:34 PM
21328	C:\Temp\Demo\Demo.mxd	1	21	Text	DBD_LC_Text_2_UpperLabel_2	Text	Mpd - Ea	5/2/2013 10:09:34 PM
21329	C:\Temp\Demo\Demo.mxd	1	21	Text	DBD_LC_Text_2_UpperLabel_2	ColorRGB	33554432	5/2/2013 10:09:34 PM
21330	C:\Temp\Demo\Demo.mxd	1	21	Text	DBD_LC_Text_2_UpperLabel_2	Size	6	5/2/2013 10:09:34 PM
21331	C:\Temp\Demo\Demo.mxd	1	21	Text	DBD_LC_Text_2_UpperLabel_2	PtX	14.9635999999991	5/2/2013 10:09:34 PM
21332	C:\Temp\Demo\Demo.mxd	1	21	Text	DBD_LC_Text_2_UpperLabel_2	PtY	3.64810000000034	5/2/2013 10:09:34 PM
21333	C:\Temp\Demo\Demo.mxd	1	21	Text	DBD_LC_Text_2_UpperLabel_2	HorizontalAlignment	esriTHACenter	5/2/2013 10:09:34 PM
21334	C:\Temp\Demo\Demo.mxd	1	21	Text	DBD_LC_Text_2_UpperLabel_2	VerticalAlignment	esriTVACenter	5/2/2013 10:09:34 PM
21335	C:\Temp\Demo\Demo.mxd	1	21	Text	DBD_LC_Text_2_UpperLabel_2	AnchorPoint	esriBottomMidPoint	5/2/2013 10:09:34 PM
21336	C:\Temp\Demo\Demo.mxd	1	21	Text	DBD_LC_Text_2_SingleLabel_1	Text	Faa	5/2/2013 10:09:34 PM
21337	C:\Temp\Demo\Demo.mxd	1	21	Text	DBD_LC_Text_2_SingleLabel_1	ColorRGB	33554432	5/2/2013 10:09:34 PM
21338	C:\Temp\Demo\Demo.mxd	1	21	Text	DBD_LC_Text_2_SingleLabel_1	Size	6	5/2/2013 10:09:34 PM
21339	C:\Temp\Demo\Demo.mxd	1	21	Text	DBD_LC_Text_2_SingleLabel_1	PtX	14.6540999999997	5/2/2013 10:09:34 PM
21340	C:\Temp\Demo\Demo.mxd	1	21	Text	DBD_LC_Text_2_SingleLabel_1	PtY	3.60310000000027	5/2/2013 10:09:34 PM
21341	C:\Temp\Demo\Demo.mxd	1	21	Text	DBD_LC_Text_2_SingleLabel_1	HorizontalAlignment	esriTHACenter	5/2/2013 10:09:34 PM
21342	C:\Temp\Demo\Demo.mxd	1	21	Text	DBD_LC_Text_2_SingleLabel_1	VerticalAlignment	esriTVACenter	5/2/2013 10:09:34 PM
21343	C:\Temp\Demo\Demo.mxd	1	21	Text	DBD_LC_Text_2_SingleLabel_1	AnchorPoint	esriCenterPoint	5/2/2013 10:09:34 PM
21344	C:\Temp\Demo\Demo.mxd	1	21	Text	DBD LC Text 2 PlusLabel	Text	+	5/2/2013 10:09:34 PM

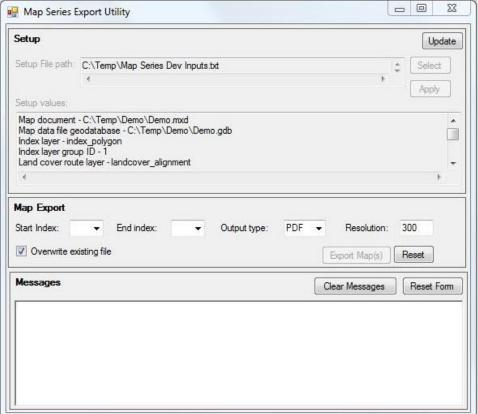
Use Clean Error Handling & Messaging





Run Export Process Outside ArcMap





Map export from within ArcMap:

2 minutes per map

Map export from outside ArcMap (same code):

2 seconds per map

Thanks for Coming